#### ARKANSAS STATE HIGHWAY AND TRANSPORTATION DEPARTMENT EQUIPMENT AND PROCUREMENT DIVISION BID INVITATION

Contract Number: Bid Opening Date:	H-13-148 March 27, 2013		11:00 a.m.	<b>BID OPENING LOCATION:</b> AHTD Equipment & Procurement Division 11302 West Baseline Road Little Rock, AR 72209	MAIL TO: AHTD Equipment & Procurement Division P.O. Box 2261 Little Rock, AR 72203	DELIVER TO: AHTD Equipment & Procurement Division 11302 West Baseline Road Little Rock, AR 72209
Sealed bids for furnisi delivery locations until	hing the commodities and/or a I the above-noted bid opening	services d date and	escribed below, subj time, and then public	ect to the Conditions on Page 2 of the cly opened at the above-noted bid opened at the above-noted bid opened bids will not be considered.		
In compliance with this opposite each item.	s Bid Invitation and subject to a	all the Con	ditions thereof, the un	dersigned offers and agrees to furnish	any and all items upon which	prices are quoted, at the price set
Company Name:				Name (Type or Print):		
Address:				Title:		
				Phone:	Fax:	
City:	State:		Zip:	E-Mail:		
Federal Tax ID or So	ocial Security No.:			Signature: Signature must be legible, Unsigned bids will be reject	original (not photocopied) and ted.	d in ink.

#### REMOVAL AND DISPOSAL OF LITTER AND MOWING AND TRIMMING OF HIGHWAY RIGHT OF WAY

The Arkansas State Highway and Transportation Department (hereafter called the "Department") will receive sealed bids for the removal and disposal of litter and mowing and trimming of highway right of way in accordance with Special Provision for Divided Highways, specifications and information attached to and made a part of this contract, for a period of one (1) year from date of award, to include up to three mowing cycles, with option to adjust acreage and/or renew upon mutual agreement of the parties.

PROJECT LOCA Job No.: 3-798	<u>ATION</u> : AH	TD District 3, P.O. E	ox 490, Hope, AR 7	1802-0490 (870-777-3457
Job Name: Hwy	y. 549 in Mil	ler County		
<b>Route:</b> 549	Section:	1 Log Mile:	04.14 to 28.02	County: Miller
Total Acreage pe	er Cycle =	(First Cycle)	501.63	
	•	(Second Cycle)	501.63	
		(Third Cycle)	552.55	

Bid prices shall include all costs of performing this contract, but shall exclude taxes (See Condition 4).

1. Removal and Disposal of Litter	Price per Acre \$
2. Mowing and Trimming of Highway Right-of-Way	Price per Acre \$
TOTAL	Total Price Per Acre \$

#### BIDS WILL BE CONSIDERED FOR COMPLETE JOB ONLY

**Bid Bond** in the amount of **\$500.00** required of all bidders at time of bid opening or bid will be rejected. <u>Personal and company checks</u> <u>are not acceptable as Bid Bonds</u>. See Condition 3 on page 2. Performance Bond in the amount of **\$500.00** will be required of successful bidder prior to providing goods/services. <u>Personal and company checks are not acceptable as Performance Bonds</u>. See Condition 3 on page 2.

Person to contact in case of damage caused by contractor's operation: <u>NAME</u> <u>ADDRESS</u>

**TELEPHONE** 

#### TWO SIGNED COPIES OF BID INVITATION MUST BE SUBMITTED

#### ARKANSAS STATE HIGHWAY AND TRANSPORTATION DEPARTMENT

#### **STANDARD BID CONDITIONS**

#### H-13-148R

- 1. ACCEPTANCE AND REJECTION: The Arkansas State Highway and Transportation Department (AHTD) reserves the right to reject any or all bids, to accept bids in whole or in part (unless otherwise indicated by bidder), to waive any informalities in bids received, to accept bids on materials or equipment with variations from specifications where efficiency of operation will not be impaired, and to award bids to best serve the interest of the State.
- 2. **PRICES:** Unless otherwise stated in the Bid Invitation, the following will apply: (1) unit prices shall be bid, (2) prices should be stated in units of quantity specified (feet, each, lbs., etc.), (3) prices must be F.O.B. destination specified in bid, (4) prices must be firm and not subject to escalation, (5) bid must be firm for acceptance for 30 days from bid opening date. In case of errors in extension, unit prices shall govern. Discounts from bid price will not be considered in making awards.
- BID BONDS AND PERFORMANCE BONDS: If required, a Bid Bond in the form of a cashier's check, certified check, or surety bond issued by a surety 3. company, in an amount stated in the Bid Invitation, must accompany bid. Personal and company checks are not acceptable as Bid Bonds. Failure to submit a Bid Bond as required will cause a bid to be rejected. The Bid Bond will be forfeited as liquidated damages if the successful bidder fails to provide a required Performance Bond within the period stipulated by AHTD or fails to honor their bid. Cashier's checks and certified checks submitted as Bid Bonds will be returned to unsuccessful bidders; surety bonds will be retained. The successful bidder will be required to furnish a Performance Bond in an amount stated in the Bid Invitation and in the form of a cashier's check, certified check, or surety bond issued by a surety company, unless otherwise stated in the Bid Invitation, as a guarantee of delivery of goods/services in accordance with the specifications and within the time established in the bid. Personal and company checks are not acceptable as Performance Bonds. In some cases, a cashier's check or certified check submitted as a Bid Bond will be held as the Performance Bond of the successful bidder. Cashier's checks or certified checks submitted as Performance Bonds will be refunded shortly after payment has been made to the successful bidder for completion of all terms of the bid; surety bonds will be retained. Surety bonds must be issued by a surety company authorized to do business in Arkansas, and must be signed by a Resident Local Agent licensed by the Arkansas State Insurance Commissioner to represent that surety company. Resident Agent's Power-of-Attorney must accompany the surety bond. Certain bids involving labor will require Performance Bonds in the form of surety bonds only (no checks of any kind allowed). In such cases, the company issuing the surety bond must comply with all stipulations herein and must be named in the U.S. Treasury listing of companies holding Certificates of Authority as acceptable sureties on Federal Bonds and as acceptable reinsuring companies. Any excess between the face amount of the bond and the underwriting limitation of the bonding company shall be protected by reinsurance provided by an acceptable reinsuring company. Annual Bid and Performance Bonds on file with E & P Division must have sufficient unencumbered funds to meet current bonding requirements, or the bid will be rejected, unless the balance is submitted as set forth above, prior to bid opening.
- 4. TAXES: The AHTD is not exempt from Arkansas State Sales and Use Taxes, or local option city/county sales taxes, when applicable, and bidders are responsible to the State Revenue Department for such taxes. These taxes should not be included in bid prices, but where required by law, will be paid by the AHTD as an addition thereto, and should be added to the billing to the AHTD. The AHTD is exempt from Federal Excise Taxes on all commodities except motor fuels; and excise taxes should not be included in bid prices except for motor fuels. Where applicable, tax exemption certificates will be furnished by the AHTD.
- 5. "ALL OR NONE" BIDS: Bidders who wish to bid "All or None" on two or more items shall so stipulate on the face of bid sheet; otherwise, bid may be awarded on an individual item basis.
- 6. **SPECIFICATIONS:** Complete specifications should be attached for any substitution or alternate offered, or where amplification is necessary. Bidder's name must be placed on all attachments to the bid.
- 7. EXCEPTIONS TO SPECIFICATIONS: Any exceptions to the bid specifications must be stated in the bid. Any exceptions to manufacturer's published literature must be stated in the bid, or it will be assumed that bidder is bidding exactly as stated in the literature.
- 8. BRAND NAME REFERENCES: All brand name references in bid specifications refer to that commodity or its equivalent, unless otherwise stated in Bid Invitation. Bidder should state brand or trade name of item being bid, if such name exists.
- FREIGHT: All freight charges should be included in bid price. Any change in common carrier rates authorized by the Interstate Commerce Commission will be adjusted if such change occurs after the bid opening date. Receipted common carrier bills that reflect ICC authorized rate changes must be furnished.
- 10. SAMPLES, LITERATURE, DEMONSTRATIONS: Samples and technical literature must be provided free of any charge within 14 days of AHTD request, and free demonstrations within 30 days, unless AHTD extends time. Failure to provide as requested within this period may cause bid to be rejected. Samples, literature and demonstrations must be substantially the same as the item(s) being bid, unless otherwise agreed to by AHTD. Samples that are not destroyed will be returned upon request at bidders expense. Samples from successful bidders may be retained for comparison with items actually furnished.
- 11. **GUARANTY:** Unless otherwise indicated in Bid Invitation, it is understood and agreed that any item offered or shipped on this bid shall be newly manufactured, latest model and design, and in first class condition; and that all containers shall be new, suitable for storage or shipment and in compliance with all applicable laws relating to construction, packaging, labeling and registration.
- 12. BACKORDERS OR DELAY IN DELIVERY: Backorders or failure to deliver within the time required may constitute default. Vendor must give written notice to the AHTD, as soon as possible, of the reason for any delay and the expected delivery date. The AHTD has the right to extend delivery if reasons appear valid. If reason or delivery date is not acceptable, vendor is in default.
- 13. DEFAULT: All commodities furnished will be subject to inspection and acceptance by AHTD after delivery. Default in promised delivery or failure to meet specifications authorizes the AHTD to cancel award or any portion of same, to reasonably purchase commodities or services elsewhere and to charge full increase, if any, in cost and handling to defaulting vendor. Applicable bonds may be forfeited.
- 14. ETHICS: "It shall be a breach of ethical standards for a person to be retained, or to retain a person, to solicit or secure a State contract upon an agreement of understanding for a commission, percentage, brokerage, or contingent fee, except for retention of bona fide employees or bona fide established commercial selling agencies maintained by the contractor for the purpose of securing business." (Arkansas Code, Annotated, Section 19-11-708).

#### Arkansas State Highway and Transportation Department Contract for the Removal and Disposal of Litter and Mowing and Trimming of Highway Right-of-Way <u>BID INFORMATION</u>

#### CONTRACT NO. H-13-148R

- 1. The Arkansas State Highway and Transportation Department (hereinafter referred to as the "Department") will enter into a contract with the successful bidder (also referred to as the "Contractor") to furnish requirements for Removal and Disposal of Litter and Mowing and Trimming of Highway Right-of-Way for the period set forth in Bid Invitation, with provision to extend annually upon mutual agreement of the parties.
- 2. Successful bidder must be covered by Workman's Compensation Insurance, and Public Liability and Property Damage Insurance in the minimum amount of \$1,000,000 per occurrence and a general aggregate limit of at least \$2,000,000. Valid Certificate of Insurance including name of insurance agent and agent's telephone number must be furnished to the Department within 10 days of notice of award of the contract, if not already on file. Failure to provide such certification in a timely manner may result in cancellation of award and/or forfeiture of Bid Bond. Contractor will not be permitted to work until proper certification has been provided to the Department. Once proper certification has been provided, Contractor is responsible to provide timely information to the Department regarding any change, update, modification, renewal or cancellation of the required insurance during the contract term or any extension thereto.
- 3. Successful bidder is solely responsible for damages to persons and vehicles or other property (including that of the State) while fulfilling the requirements of this contract. No agency, board or commission of the State of Arkansas (including the Department and the Arkansas Highway Commission) assumes any liability whatsoever for damages caused by the Contractor. All such claims must be handled by Contractor and Contractor's insurance company. Contractor is expected to handle any claim arising from activities in fulfillment of this contract in a prompt and timely manner. Bidder shall furnish the name, address and phone number of the person (Contractor or designated employee) to be contacted in case of questions regarding damages resulting from Contractor's operations in fulfillment of this contract.
- 4. Successful bidder shall notify the Department immediately if unable to begin or complete work in accordance with specifications. If Contractor cannot resolve the problems and fulfill contract obligations in a manner and time frame agreeable to the Department, the Department shall have the option of canceling the contract effective immediately and/or deducting the cost of completion of the work from any amount due the Contractor.
- 5. All work under this contract is subject to inspection and acceptance by the Department. Payment will be made only for work completed and accepted. No advance payment is permitted. Work completed and accepted under this contract shall be paid for at the price bid per acre (plus applicable state and local taxes, listed separately on invoice) and shall be full and complete compensation for furnishing all labor, tools, equipment and incidentals necessary to fulfill the contract requirements in a satisfactory and proper manner.
- 6. Invoicing may be submitted for payment no less than every two (2) weeks during each cycle for work completed and accepted. Applicable taxes must be listed separate from price per acre on invoice. Invoicing shall be submitted to the District Office listed on the Bid Invitation.
- 7. Failure of Contractor to comply with any provisions of this contract may result in termination of the contract, prohibition of bidding on subsequent contracts, and other remedies provided by law. This contract is expressly subject to termination by the Department, for cause, upon giving the Contractor 30 days notice of intent, with reasons, to terminate.
- 8. Successful bidder is responsible for paying all involved employees, subcontractors, suppliers, and any applicable tax entities (State of Arkansas, city, county, etc.) in a prompt and timely manner.
- 9. This contract may be extended, at the original bid prices, upon the Department's giving written notice to Contractor of desire to extend and receiving the Contractor's agreement to the extension. Expiration date of any extension shall be the anniversary date of the original award. Extension may be made on an annual basis, not to exceed the maximum number of extensions permitted by State Law.
- 10. The total acreage of this contract can be increased or decreased upon the Department giving written notice to Contractor of desire to increase or decrease and receiving the Contractor's agreement to this increase or decrease.

## ARKANSAS STATE HIGHWAY AND TRANSPORTATION DEPARTMENT

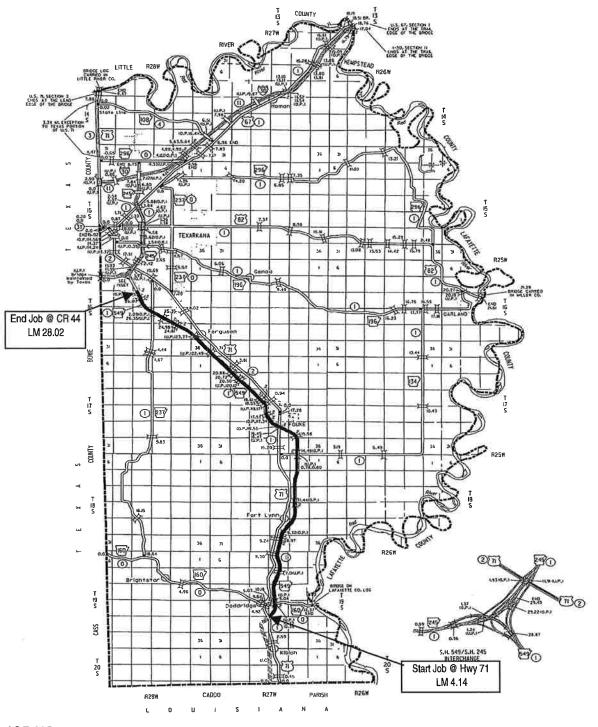
### **NOTICE OF NONDISCRIMINATION**

State Highway and Transportation The Arkansas (Department) complies with all civil rights provisions of and related authorities that prohibit federal statutes discrimination in programs and activities receiving federal financial assistance. Therefore the Department does not discriminate on the basis of race, sex, color, age, national origin, religion or disability, in the admission, access to and treatment in the Department's programs and activities, as well the Department's hiring or employment practices. as Complaints of alleged discrimination and inquiries regarding the Department's nondiscrimination policies may be directed Joanna P. Nelson Section Head EEO/DBE to \_ (ADA/504/Title VI Coordinator), P. O. Box 2261, Little Rock, AR 72203, (501) 569-2298, (Voice/TTY 711), or the following email address:

joanna.nelson@arkansashighways.com.

This notice is available from the ADA/504/Title VI Coordinator in large print, on audiotape and in Braille.

LOCATION MAP



JOB NO.:

JOB NAME: 549 - MILLER COUNTY MOWING

ROUTE: 549 SECTION: 1

COUNTY: MILLER (46)

ARKANSAS STATE HIGHWAY AND TRANSPORTATION DEPARTMENT SUPPLY CONTRACT FOR MOWING AND TRIMMING OF HIGHWAY RIGHT OF WAY QUANTITIES FORM FOR ONE (1) MOWING CYCLE

Job No.: Route: 549

Job Limits: L.M. 4.14 (HWY. 71) to L.M. 28.02 (C.R. 44) County: Miller

Bidder:

Section Limits		Wid	Width (ft.)		1 st, 2 nd, & 3 rd Cycles
Log Mile	Length	Left Main Lanes	Right Main	in Lanes	Mowing
From To	(miles)	Left Right	Left	Right	Acres
NORTHBOUND		(refer to southbound)			
4.29 4.34	0.05	(inside ramp limits)	37	30	0.41
	0.50		37	30	4.06
5.04 6.64	1.60		37	30	12.99
	0.50	(inside ramp limits)	37	30	4.06
	1.40		37	30	11.37
9.04 9.34	0.30		37	30	2.44
9.34 11.44	2.10		37	30	17.05
	_		37	30	24.36
14.44 15.54			37	30	8.93
			37	30	4.06
		(inside ramp limits)	37	30	2.44
16.64 16.74		(inside ramp limits)	37	30	0.81
	_		37	30	3.41
			37	30	3.17
	0.50	(inside ramp limits)	37	30	4.06
18.64 23.52			37	30	39.63
		(inside ramp limits)	37	30	4.14
			37	30	5.93
25.09 26.13			37	30	8.45
	0.51	(inside ramp limits)	37	30	4.14
	_		37	30	9.91

**Total Log Miles** ( . 23.88 Acres Per Cycle:

175.82 Page Total

County: N	Miller								
Se	Section Limits				Width			1st & 2 nd Cycle	3 rd Cycle
	Log Mile		Length	Left Main Lanes	Lanes	Right Ma	Right Main Lanes	Mowing	Mowing
From	c	리	(	Left	Right	Left	Right	Acres	Acres
RTHBOUN	D (DRAINAG	E/TRANS	NORTHBOUND (DRAINAGE/TRANSITION AREAS)						
1.94		5.04	drainage/trans	drainage/transition at bridge				0.55	0.55
.04		5.14	drainage/trans	drainage/transition at bridge				0.94	0.94
5.14		5.34	drainage					0.48	0.48
5.74		5.94	drainage					0.27	0.27
5.14		6.44	drainage					0.38	0.38
6.84		7.14	drainage					0.57	0.57
6.74		7.04	between ramp	between ramp/bridge (additional for 3rd transition mowing only)	onal for 3rd tra	ansition mow	ing only)	0.00	1.32
	7.04		transition @ b	transition @ bridge (both sides)	es)			0.34	0.34
7.04		7.24	between ramp	between ramp/bridge (additional for 3rd transition mowing only)	onal for 3rd tra	ansition mow	ing only)	0.00	1.70
7.64		7.74	drainage					0.31	0.31
	7.94		drainage					0.03	0.03
8.04		8.14	drainage					0.15	0.15
	8.14		drainage - north of RCBC	rth of RCBC				0.03	0.03
8.14		8.64	drainage to r/w	2				0.57	0.57
8.64		8.84	drainage to r/w	N				0.23	0.23
8.84		8.94	drainage to r/	drainage to r/w (includes transition @ bridge)	nsition @ brid	ge)		0.23	0.23
	9.04		transition @ bridge	ridge				0.10	0.10
9.04		9.34	drainage to r/w	2				0.00	1.34
	9.34		transition @ bridge	ridge				0.10	0.10
	9.34		transition @ bridge	ridge				0.10	0.10
		9.54	drainage					0.14	0.14
9.54		9.74	drainage					0.19	0.19
9.74		9.74	drainage					0.06	0.06
9.74		9.84	drainage					0.13	0.13
9.84		9.94	drainage					0.08	0.08
	9.94		drainage @ riprap	prap				0.03	0.03
9.94		10.44	drainage					0.86	0.86
	10 04		drainage off project	iniant				0.02	0.02

ARKANSAS STATE HIGHWAY AND TRANSPORTATION DEPARTMENT SUPPLY CONTRACT FOR MOWING AND TRIMMING OF HIGHWAY RIGHT OF WAY QUANTITIES FORM FOR ONE (1) MOWING CYCLE

Page 2 of 11

Acres Per Cycle:

1 st & 2 nd Cycles 6.89

11.25 3 rd Cycle

# SUPPLY CONTRACT FOR MOWING AND TRIMMING OF HIGHWAY RIGHT OF WAY **ARKANSAS STATE HIGHWAY AND TRANSPORTATION DEPARTMENT** QUANTITIES FORM FOR ONE (1) MOWING CYCLE

Route: Job No.: 549

Job Limits: L.M. 4.14 (HWY. 71) to L.M. 28.02 (C.R. 44)

Miller

Bidder:

County: NORTHBOUND (DRAINAGE/TRANSITION AREAS) From 18.22 17.64 17.94 17.00 16.24 15.64 15.44 14.24 13.84 16.64 14.44 13.54 11.74 10.54 Section Limits Log Mile 17.45 12.44 12.64 11.44 15.64 14.44 14.44 11.44 18.22 17.42 16.64 16.54 17.71 17.42 16.77 16.14 15.54 18.44 18.22 14.74 14.44 14.24 13.84 13.54 11.44 岗 drainage drainage drainage drainage between ramp/bridge (additional for 3rd transition mowing only) transition @ bridge (both sides) transition @ bridge transition @ bridge drainage drainage @ Boggy Creek (outside C of A fence) drainage to r/w drainage transition @ bridge transition @ bridge drainage to r/w drainage to r/w drainage off project drainage off project between ramp/bridge (additional for 3rd transition mowing only) transition @ bridge transition @ bridge drainage to r/w between ramp/bridge (additional for 3rd transition mowing only) transition @ bridge (both sides) between ramp/bridge (additional for 3rd transition mowing only) Length Left Left Main Lanes Right Width Left Right Main Lanes 1st & 2 nd Cycle Mowing 0.38 0.10 0.32 0.55 2.29 2.29 0.03 3.31 0.10 0.10 Acres 0.00 0.28 1.21 0.28 0.24 0.10 0.10 1.50 1.12 3 rd Cycle Mowing Acres 0.24 1.50 0.10 0.10 0.82 0.55 1.30 2.29 2.03 0.28 0.10 0.10 1.21 0.77 0.03 0.03 0.10 0.10 0.28 1.12 1.50 1.35

Acres Per Cycle:

1 st & 2 nd Cycles 14.21 3 rd Cycle 19.91

TOTAL FOR PG. 3 ONLY

Page 3 of 11

SUPPLY CONTRACT FOR MOWING AND TRIMMING OF HIGHWAY RIGHT OF WAY **ARKANSAS STATE HIGHWAY AND TRANSPORTATION DEPARTMENT** QUANTITIES FORM FOR ONE (1) MOWING CYCLE

Job No.: \_\_\_\_\_\_549

Job Limits: L.M. 4.14 (HWY. 71) to L.M. 28.02 (C.R. 44)

Bidder:

NORTHBOUND (DRAINAGE/TRANSITION AREAS) County: 25.38 25.43 24.87 23.86 24.35 22.91 23.58 21.99 21.15 21.32 20.26 20.72 20.77 19.93 18.64 From 19.54 Section Limits Miller Log Mile 25.09 21.65 19.14 25.05 22.74 22.54 20.21 19.87 19.86 24.86 23.86 25.05 24.86 24.09 23.86 22.09 21.48 21.32 20.72 18.84 25.54 25.42 22.99 20.91 20.75 19.97 19.66 러 drainage drainage | drainage adjacent to riprap drainage | | transition to RCBC headwall between ramp/bridge (additional for 3rd transition mowing only) transition @ bridge (both sides) drainage drainage transition @ bridge transition @ bridge drainage drainage drainage drainage drainage off project drainage off project drainage drainage adjacent to riprap transition @ bridges (both sides) drainage off project drainage on outside of ditch drainage on inside of ditch transition @ bridges (both sides) drainage off project drainage between ramp/bridge (additional for 3rd transition mowing only) Length Left Main Lanes Left Right Width Right Main Lanes Left Right 1st & 2 nd Cycle Mowing 0.09 0.27 0.07 0.13 0.24 0.24 0.24 0.79 0.01 0.18 0.03 0.33 0.03 Acres 0.11 0.31 0.18 0.11 0.28 1.43 0.83 0.11 1.28 0.03 0.13 3 rd Cycle Mowing Acres 0.11 0.18 0.31 0.11 1.43 0.83 0.28 0.11 1.28 0.01 0.14 0.24 0.04 0.27 0.09 0.23 0.79 0.03 0.18 0.03 0.03 0.33 0.13 0.07

TOTAL FOR PG, 4 ONLY
Acres Per Cycle:

1 st & 2 nd Cycles

3 rd Cycle

7.46

7.46

Page 4 of 11

Page 5 of 11

206.28	1.90	1 st & 2 nd Cycles
219.43	4.99	3 rd Cycle

Acres Per Cycle: Total Northbound Acres (pgs. 1-5):

Section Limits			Width			1st & 2 nd Cycle	3 rd Cycle
Log Mile	Length	Left Main Lanes	1 Lanes	Right Main Lanes	in Lanes	Mowing	Mowing
From To		Left	Right	Left	Right	Acres	Acres
<b>NORTHBOUND (DRAINAGE/TRANSITION AREAS)</b>	SITION AREAS	)					
25.54 25.74	drainage					0.45	0.45
26.00	drainage					0.04	0.04
26.19 26.46	between ram	between ramp/bridge (additional for 3rd transition mowing only)	ional for 3rd tra	ansition mowil	ng only)	0.00	1.62
26.46	transition @ t	transition @ bridges (both sides)	ides)			0.23	0.23
26.46 26.70	between ram	between ramp/bridge (additional for 3rd transition mowing only)	ional for 3rd tra	ansition mowi	ng only)	0.00	1.47
26.80 27.05	drainage					0.44	0.44
27.45 27.61	drainage					0.28	0.28
	drainage					0.30	0.30
28.02	transition @ I	transition @ bridge (south side - end of contract log miles)	ide - end of co	Intract log mile	(Se	0.16	0.16

Job No.: Route: 549 Job Limits: L.M. 4.14 (HWY. 71) to L.M. 28.02 (C.R. 44)

Bidder:

ARKANSAS STATE HIGHWAY AND TRANSPORTATION DEPARTMENT SUPPLY CONTRACT FOR MOWING AND TRIMMING OF HIGHWAY RIGHT OF WAY QUANTITIES FORM FOR ONE (1) MOWING CYCLE

Page 6 of 11

Total Log Miles 23.88

> TOTAL FOR PG. 6 ONLY 175.42

Acres Per Cycle:

4.29 County: Southbound for normal mowing only. Refer to pgs. 7-10 for additional southbound areas for drainage and transitions. 24.34 25.07 26.28 26.79 18.61 23.53 17.93 16.87 17.45 16.64 15.64 16.34 <u>11.44</u> 14.44 9.34 9.04 5.14 From 6.74 7.44 4.54 Section Limits Miller Log Mile 25.01 26.02 26.70 16.14 16.54 18.52 23.52 24.09 16.85 17.42 17.71 14.44 15.54 8.94 6.64 28.02 11.44 9.34 5.04 7.24 4.34 러 Length (miles) 0.21 0.55 0.26 0.67 0.95 0.42 2.10 3.00 1.10 0.50 0.20 1.50 0.30 0.05 0.59 4.91 0.56 0.50 1.50 1.23 Left Main Lanes Left Right <u>37</u> <u>37</u> <u>37</u> <u>37</u> <u>37</u> <u>37</u> <u>37</u> 37 37 37 37 37 33 Width (inside ramp limits) F (refer to northbound) Left Right Main Lanes Left Right 1 st, 2 nd, & 3 rd Cycles Mowing 24.36 39.88 17.05 Acres 0.41 4.06 9.99 3.41 5.44 7.72 4.55 4.79 2.11 8.93 4.06 1.62 1.71 4.47 2.44 12.18 4.06 12.18

SUPPLY CONTRACT FOR MOWING AND TRIMMING OF HIGHWAY RIGHT OF WAY **ARKANSAS STATE HIGHWAY AND TRANSPORTATION DEPARTMENT QUANTITIES FORM FOR ONE (1) MOWING CYCLE** 

Route: Job No.: 549

Job Limits: L.M. 4.14 (HWY. 71) to L.M. 28.02 (C.R. 44)

Bidder:

# ARKANSAS STATE HIGHWAY AND TRANSPORTATION DEPARTMENT SUPPLY CONTRACT FOR MOWING AND TRIMMING OF HIGHWAY RIGHT OF WAY QUANTITIES FORM FOR ONE (1) MOWING CYCLE

Job No.:\_\_\_\_\_\_ Route: <u>549</u> Job Limits: <u>L.M. 4.14 (HWY. 71) to L.M. 28.02 (C.R. 44)</u> County: <u>Miller</u>

Bidder:

Section Limits	00		Width		1st & 2 nd Cycle	3 rd Cycle
Log Mile		Length	Left Main Lanes	Right Main Lanes	Mowing	Mowing
From	Ъ			Left Right	Acres	Acres
SOUTHBOUND (DRAINAGE/TRANSITION AREAS	AGE/TRAN	SITION AREAS				
4.54	4.94	drainage			0.26	0.26
4.94	5.04	drainage/tran	drainage/transition @ bridge		0.80	0.80
5.14	5.14	drainage/tran	drainage/transition @ bridge		0.52	0.52
5.14	5.34	drainage			0.46	0.46
5.34	5.64	drainage to narrow R/W	arrow R/W		1.18	1.18
5.64	5.84	drainage			0.34	0.34
5.84	6.04	drainage back of riprap	k of riprap		0.12	0.12
6.04	6.14	drainage			0.07	0.07
6.14	6.64	drainage			0.87	0.87
6.74	7.04	drainage			0.37	0.37
6.74	7.04	between ram	between ramp/bridge (additional for 3rd transition mowing only)	ransition mowing only)	0.00	1.54
7.04		transition @ t	transition @ bridge (both sides)		0.41	0.41
7.04	7.24	between ram	between ramp/bridge (additional for 3rd transition mowing only)	ransition mowing only)	0.00	1.61
7.14	7.24	drainage			0.10	0.10
7.54	7.74	drainage			0.10	0.10
7.74	7.94	drainage			0.27	0.27
7.94	8.14	drainage			0.24	0.24
8.14	8.14	drainage to R	drainage to R/W - adjacent to HWY 71		0.62	0.62
8.14	8.24	drainage to R	drainage to R/W - adjacent to HWY 71		0.92	0.92
8.24	8.94	drainage to R	drainage to R/W - adjacent to HWY 71		8.26	8.26
9.04	9.34	drainage to R	drainage to R/W - adjacent to HWY 71		2.15	2.15
9.34	9.44	adjacent to HWY 71	WY 71		1.53	1.53
9.44	9.54	drainage			0.04	0.04
9.54	9.74	drainage			0.29	0.29
0 7/	9.84	drainage			0.08	0.08

Acres Per Cycle:

1 st & 2 nd Cycles 20.00

3 rd Cycle 23.15

TOTAL FOR PG. 7 ONLY

Page 7 of 11

Page 8 of 11

1 st & 2 nd Cycles	TOTAL FOR PG. 8 ONLY 19.65
3 rd Cycle	22.07

Acres Per Cycle:

Sec	Section Limits		Width	
	Log Mile	Length	Left Main Lanes	Right Main Lanes
From	<u>о</u> Т		Left Right	Left Right
SOUTHBOUND	SOUTHBOUND (DRAINAGE/TRANSITION AREAS)	SITION AREAS)		
9	9.84	drainage off project	roject	
9.84	10.04	drainage		
1	10.04	drainage off project	roject	
10.34	10.44	drainage		
10.54	11.44	drainage		
÷	11.14	drainage off project	roject	
÷	11.44	transition @ b	transition @ bridge (both sides)	
11.64	12.44	drainage to R	drainage to R/W - adjacent to HWY 71	
12.44	12.64	drainage to R	drainage to R/W - adjacent to HWY 71	
12.64	14.24	drainage to narrow R/W	arrow R/W	
14.24	14.44	drainage		
1	14.44	transition @ bridge	ridge	
1	14.44	transition @ bridge	ridge	
14.44	14.74	drainage		
15.54	15.54	drainage to narrow R/W	arrow R/W	
11	15.64	Boggy Creek	Boggy Creek - included in calcs. on northbound (1.30 ac.)	thbound (1.30 ac.)
15.64	16.14	drainage to narrow R/W	ITOW R/W	
16.34	16.54	between ramp	between ramp/bridge (additional for 3rd transition mowing only)	transition mowing only)
16.54	16.64	transition @ b	transition @ bridge (both sides)	
16.64	16.80	between ramp	between ramp/bridge (additional for 3rd transition mowing only)	transition mowing only)
	17.04	drainage @ RCBC	CBC	
-	17.44	bridge transiti	bridge transitions (both ends)	
-	17.64	drainage @ RCBC	CBC	
17 A C	17.71	drainage		

Job No.: Route:

Job Limits: \_\_\_\_ County: \_\_\_\_ L.M. 4.14 (HWY. 71) to L.M. 28.02 (C.R. 44)

Bidder:

ARKANSAS STATE HIGHWAY AND TRANSPORTATION DEPARTMENT SUPPLY CONTRACT FOR MOWING AND TRIMMING OF HIGHWAY RIGHT OF WAY QUANTITIES FORM FOR ONE (1) MOWING CYCLE

Miller

549

# SUPPLY CONTRACT FOR MOWING AND TRIMMING OF HIGHWAY RIGHT OF WAY **ARKANSAS STATE HIGHWAY AND TRANSPORTATION DEPARTMENT QUANTITIES FORM FOR ONE (1) MOWING CYCLE**

Job No.: Route: 549 Job Limits: <u>L.M. 4.14 (HWY. 71) to L.M. 28.02 (C.R. 44)</u> County: Miller

Bidder:

SOUTHBOUND (DRAINAGE/TRANSITION AREAS) County: 22.91 22.48 21.99 21.18 20.61 20.44 20.88 20.22 19.06 18.61 18.83 19.98 18.22 From 19.56 17.93 Section Limits 21.69 23.18 22.77 22.48 21.47 20.88 20.53 20.22 18.22 19.05 Log Mile 22.99 22.75 22.09 20.49 21.37 21.18 20.88 20.40 19.99 19.68 19.39 18.87 18.83 18.44 18.22 익 drainage adjacent to riprap drainage drainage transition @ bridge (both sides) drainage drainage drainage drainage drainage dff project drainage off project drainage off project drainage off project drainage off project drainage dff project dff project drainage dff project drainage dff project drainage dff project dff drainage drainage drainage drainage adjacent to riprap drainage off project drainage transition @ fence/gate drainage adjacent to riprap drainage drainage adjacent to riprap between ramp/bridge (additional for 3rd transition mowing only) transition @ bridge (both sides) drainage off project drainage off project transition @ bridge (both sides) drainage south of RCBC drainage both sides of riprap between ramp/bridge (additional for 3rd transition mowing only) Length Left Left Main Lanes Left Right Width Right Main Lanes Left Right 1st & 2 nd Cycle Mowing 0.14 0.32 0.07 0.01 0.24 0.11 0.39 0.00 0.07 0.23 0.24 0.07 0.18 0.07 0.25 0.00 0.12 0.42 0.02 0.00 0.02 0.06 Acres 3 rd Cycle Mowing Acres 0.02 0.06 0.42 0.14 0.32 0.07 0.01 0.24 0.11 0.39 0.01 0.07 0.24 0.23 0.07 0.18 0.07 0.25 0,12 1.03 1.43 0.41 1.65

TOTAL FOR PG. 9 ONLY

1 st & 2 nd Cycles

3 rd Cycle

8.54

3.76

Acres Per Cycle:

23.53

23.86

23.86

transition @ bridge (both sides)

between ramp/bridge (additional for 3rd transition mowing only)

0.00

0.14

0.67

ARKANSAS STATE HIGHWAY AND TRANSPORTATION DEPARTMENT SUPPLY CONTRACT FOR MOWING AND TRIMMING OF HIGHWAY RIGHT OF WAY **QUANTITIES FORM FOR ONE (1) MOWING CYCLE** 

Job No.: \_\_\_\_ Route: Job Limits: \_L County: \_\_\_\_ 549

L.M. 4.14 (HWY. 71) to L.M. 28.02 (C.R. 44) Miller

Bidder:

			27.87	27.56	26.79	26.46		26.28	Ì	25.87	25.47		25.09	25.07			24.89		24.73	24.67	23.86	SOUTHBOUN	From		Se
		28.02	28	2	26	26	26.46	26	25.99	26	28	25.38	28	28	25.01		2!	24.89	2,	24	2	D (DRAINAGE		Log Mile	Section Limits
Total	_	transitio	28.02 drainage		26.87 drainage	26.70 betweer	transitio	26.46 betweer	drainage	26.02 drainage	25.54 drainage	drainage	25.34 backslo	25.09 drainage	transitio		25.09 4-Mile C	transitio	24.89 drainage		24.09 betweer	SOUTHBOUND (DRAINAGE/TRANSITION AREAS)	To	Length	
Acres Per Cycle: Total Southbound Acres (pgs. 6-10):		transition @ bridge (south side)				between ramp/bridge (additional for 3rd transition mowing only)	transition @ bridge (both sides)	between ramp/bridge (additional for 3rd transition mowing only)	drainage off project	•	-	drainage/transition @ RCBC	backslope along dumped riprap	drainage & transition to bridge (within C of A)	transition @ bridge	large chann	4-Mile Creek (outside C of A fence, under bridges	transition to RCBC headwall	8	drainage adjacent to riprap	between ramp/bridge (additional for 3rd transition mowing only)	REAS)	Left		
Acres Per Cycle: <b>cres (pgs. 6-10):</b>		i side)				ditional for 3rd tra	sides)	ditional for 3rd tra				BC	riprap	ridge (within C of		large channel/channel slopes - 2nd mowing only, shown und	f A fence, under I	vall		p	ditional for 3rd tra		Right	Left Main Lanes	Width
						nsition mowing o		nsition mowing o	_					A)		s - 2nd mowing or	bridges,				insition mowing o		Left	Right Main Lanes	
						nly)		nly)								nly, shown under					nly)		Right	anes	
1 st & 2 nd Cycles 3.12 221.95		0.18	0.32	0.04	0.09	0.00	0.23	0.00	0.04	0.25	0.36	0.62	0.16	0.27	0.18	er 3rd mowing for quantity only)	0.00	0.11	0.19	0.08	0.00		Acres	Mowing	1st & 2 nd Cycle
3 rd Cycle 9.69 <b>238.87</b>		0.18	0.32	0.04	0.09	1.43	0.23	1.06	0.04	0.25	0.36	0.62	0.16	0.27	0.18	)	2.73	0.11	0.19	0.08	1.35		Acres	Mowing	3 rd Cycle

Page 10 of 11

Page 11 of 11

\* List Each Interchange by L.M. No. and Acres to be mowed

15	501.63	221.95	206.28	73.40	1 st & 2 nd Cycles
1555.82	552.55	238.87	219.43	94.25	3 rd Cycle

TOTAL CONTRACT ACRES:

TOTAL PROJECT ACRES:

Interchanges - Acres: Total Northbound Acres (pgs1-5): Total Southbound Acres (pgs. 6-10):

Summary:

					26.13	23.52	17.84	16.14			9.03	8.94	6.64			4.14	INTERCHANG	From		Se
					26.73	24.34	18.64	17.00	11.44	9.34	9.04	9.03	7.54		4.24	4.54	INTERCHANGES/RAMPSADDITIONAL AREAS	To	Log Mile	Section Limits
					HWY 237 (ramps 1-4)	C.R. 10 (ramps 1-4)	North Fouke F	HWY 71/Fouke (ramps 1-4)	Outside C of /	Outside C of /	Outside of C (	Outside of C	C.R. 197 (ramps 1-4)		Kelley Bayou	HWY 71/Dode	VAL AREAS		Length	
-					mps 1-4)	)s 1-4)	North Fouke Road (ramps 1-4)	(ramps 1-4)	Outside C of A fence along CR 8 and west of 549 to R/W fence	Outside C of A fence along CR 12	Outside of C of A fence, northwest of Sulphur River bridges	Outside of C of A fence, southwest of Sulphur River bridges	1ps 1-4)	quantity only)	Kelley Bayou - 2nd mowing only (shown under 3rd mowing for	HWY 71/Doddridge (ramps 2/3)		Left	Left Main Lanes	
							4)		R 8 and west of	;R 12	hwest of Sulph	hwest of Sulph			nly (shown und	/3)		Right	Lanes	Width
									of 549 to R/W f		ur River bridge	ur River bridge			der 3rd mowing			Left	Right Main Lanes	
									ence		S	St			) for			Right	anes	
					13.24	16.42	13.53	12.51	0.16	0.43	0.24	0.37	11.09		0.00	5.41		Acres	Mowing	1st & 2 nd Cycle
					15.79	20.23	17.99	15.01	0.16	0.43	0.24	0.37	15.70		2.83	5.50		Acres	Mowing	3 rd Cycle

Miller

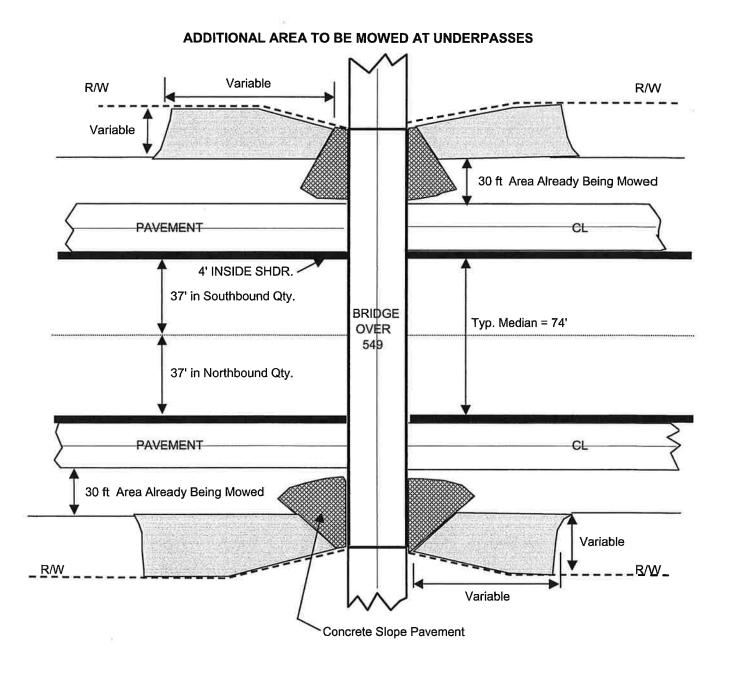
SUPPLY CONTRACT FOR MOWING AND TRIMMING OF HIGHWAY RIGHT OF WAY QUANTITIES FORM FOR ONE (1) MOWING CYCLE

ARKANSAS STATE HIGHWAY AND TRANSPORTATION DEPARTMENT

Bidder:

Job No.: Route: 549

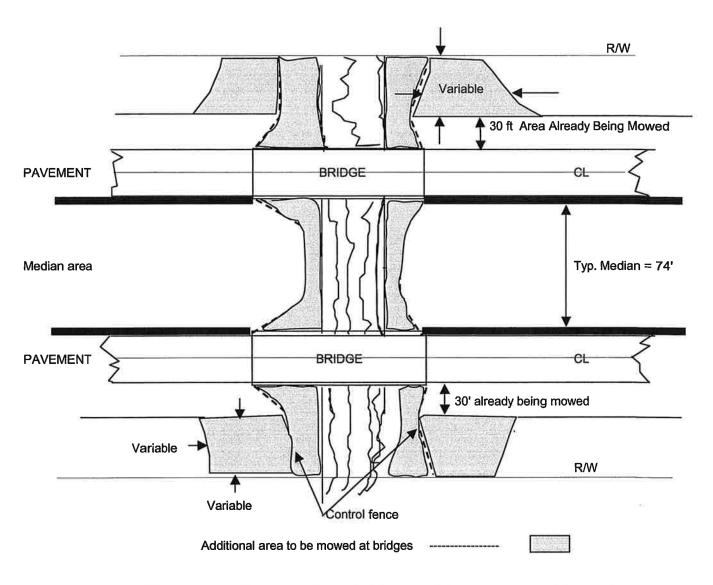
Job Limits: \_ County: \_\_ .M. 4.14 (HWY. 71) to L.M. 28.02 (C.R. 44)



Additional Area to be mowed -

Slopes - To C of A Fence

Acres per Underpass: Variable



#### ADDITIONAL AREA TO BE MOWED AT BRIDGES

Note: Area between fence & water is to be mowed if there is a gate available to get in.