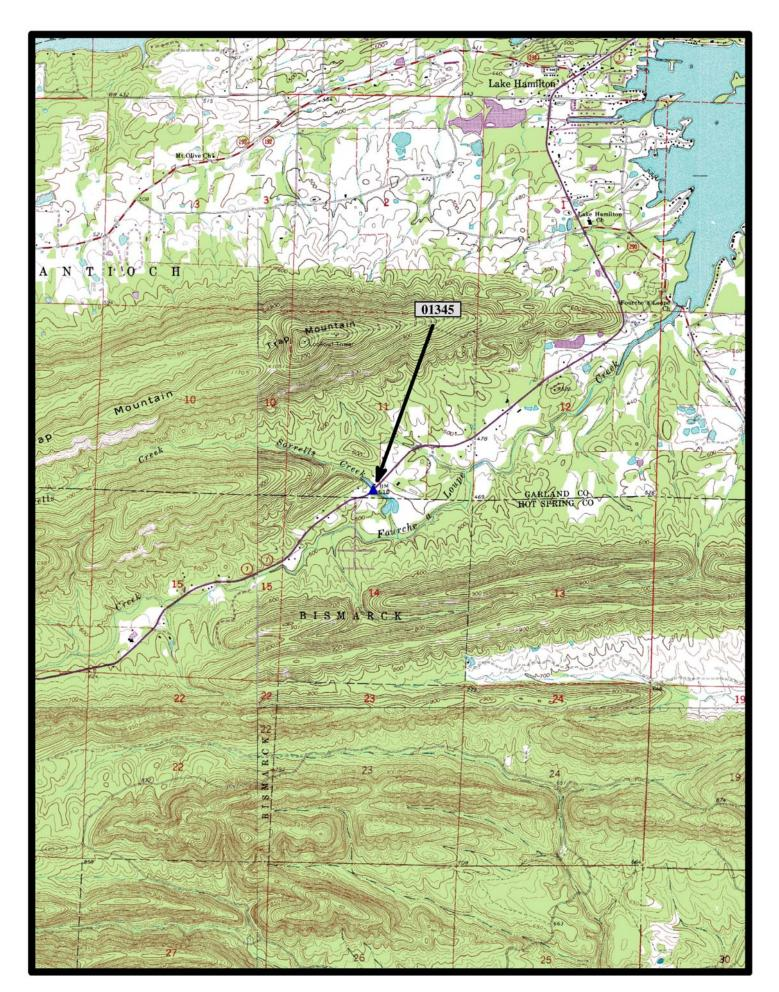


## Concrete Arch, Deck - Closed Spandrel Bridges



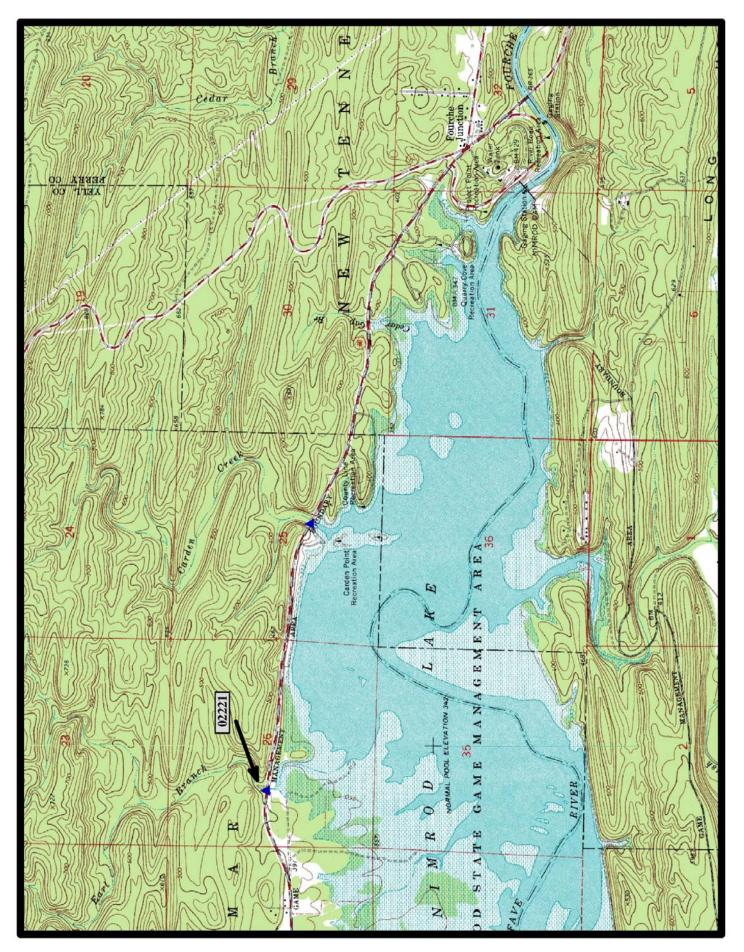
HISTORIC BRIDGE #01345 STATE HIGHWAY 7 GARLAND COUNTY CONCRETE ARCH, DECK—CLOSED SPANDREL CROSSES - SORRELLS CREEK DATE OF CONSTRUCTION – 1930 BUILDER - WEST ARKANSAS CONSTRUCTION COMPANY, MCALISTER, OK HISTORIC BRIDGE INVENTORY DATE - 2005 SHPO NUMBER - GA0248 HAER NUMBER -DATE LISTED ON NATIONAL REGISTER -LAT./LONG. 34:23:31.62, -93:06:51.48



Hot Springs South 7.5 min. Quad



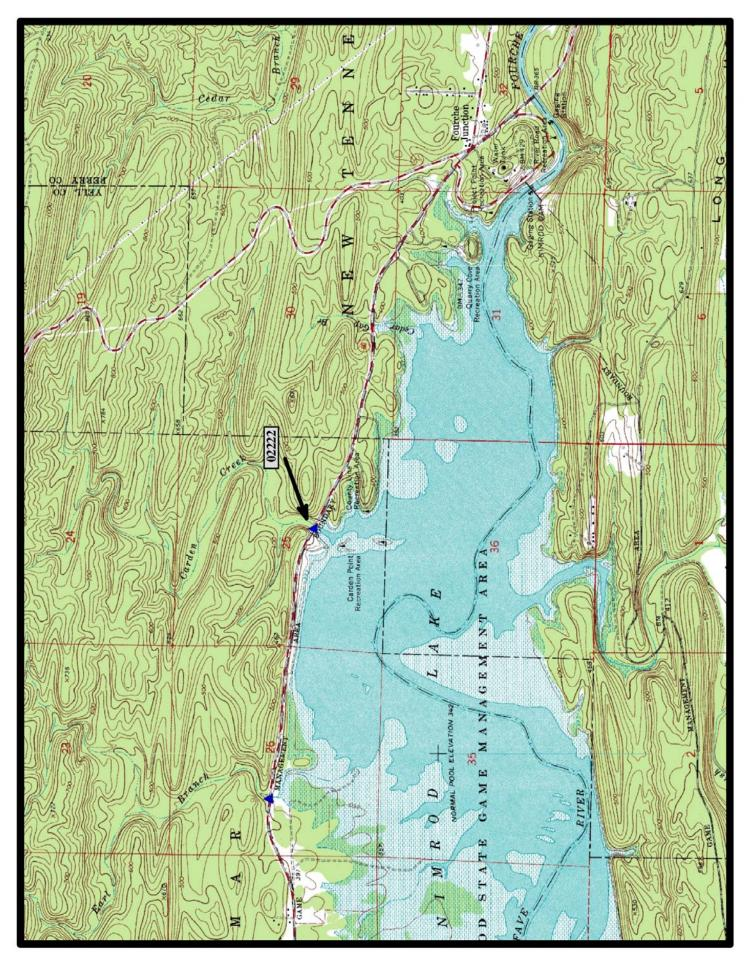
HISTORIC BRIDGE #02221 STATE HIGHWAY 60 YELL COUNTY CONCRETE ARCH, DECK—CLOSED SPANDREL CROSSES - EARL BRANCH DATE OF CONSTRUCTION – 1942 BUILDER - US CORPS OF ENGINEERS HISTORIC BRIDGE INVENTORY DATE - 2000 SHPO NUMBER - YE0118 HAER NUMBER -DATE LISTED ON NATIONAL REGISTER -LAT./LONG. 34:58:12.63, -93:12:43.86



Nimrod Dam 7.5 min. Quad



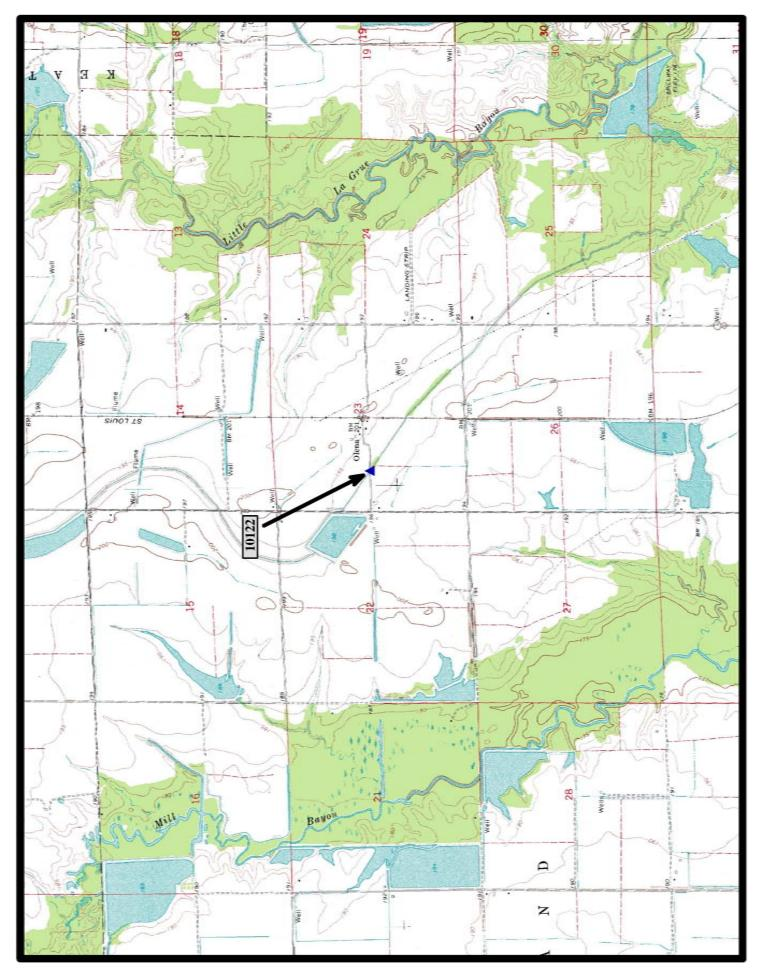
HISTORIC BRIDGE #02222 STATE HIGHWAY 60 YELL COUNTY CONCRETE ARCH, DECK—CLOSED SPANDREL CROSSES - CARTER CREEK DATE OF CONSTRUCTION – 1942 BUILDER - US CORPS OF ENGINEERS HISTORIC BRIDGE INVENTORY DATE - 2000 SHPO NUMBER - YE0119 HAER NUMBER -DATE LISTED ON NATIONAL REGISTER -LAT./LONG. 34:58:01.58, -93:11:20.91



Nimrod Dam 7.5 min. Quad



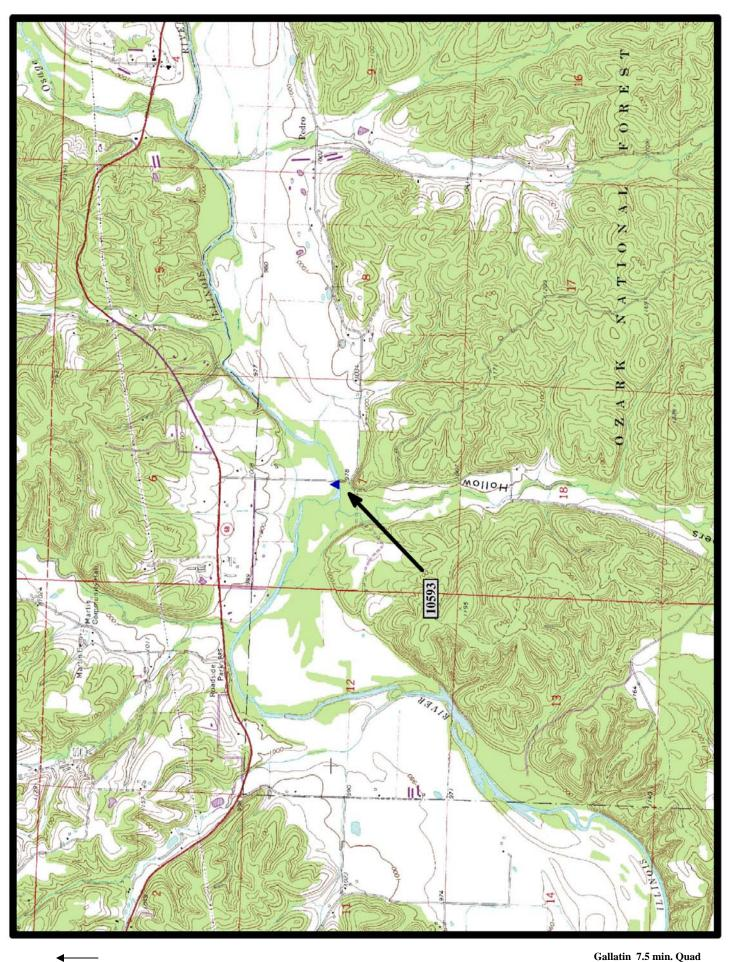
HISTORIC BRIDGE #10122 COUNTY ROAD 402 ARKANSAS COUNTY CONCRETE ARCH, DECK—CLOSED SPANDREL CROSSES - DRAINAGE DITCH DATE OF CONSTRUCTION – 1936 BUILDER - UNKNOWN HISTORIC BRIDGE INVENTORY DATE - 2005 SHPO NUMBER - AR0103 HAER NUMBER -DATE LISTED ON NATIONAL REGISTER -LAT./LONG. 34:20:07.55, -91:24:55.15



DeWitt SW 7.5 min. Quad



HISTORIC BRIDGE #10593 COUNTY ROAD 3 BENTON COUNTY CONCRETE ARCH, DECK—CLOSED SPANDREL CROSSES - ILLINOIS RIVER DATE OF CONSTRUCTION – 1922 BUILDER - LUTEN BRIDGE COMPANY, KNOXVILLE, TN HISTORIC BRIDGE INVENTORY DATE - 1987 SHPO NUMBER - BE3032 HAER NUMBER - AR-28 DATE LISTED ON NATIONAL REGISTER - 1/28/1988 LAT./LONG. 36:09:59.89, -94:26:01.69



North